

Bickley Outdoor Recreation Camp

Emergency Response Procedures

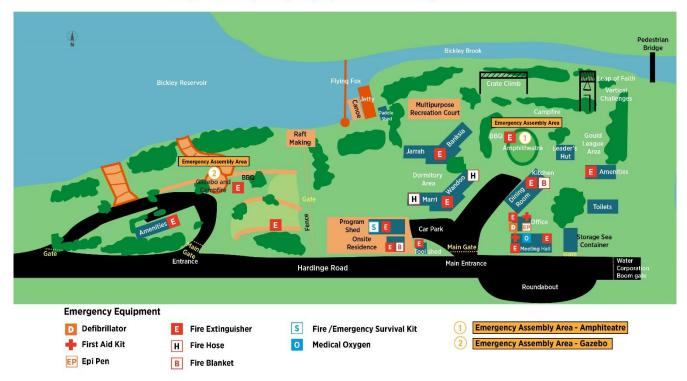


Emergency Contact Numbers

Bickley Outdoor Recreation Camp End of Hardinge Rd, Orange Grove, WA (Nearest intersection - White Rd)

BICKLEY CAMP	Office	9492 9781	
	On call staff member	0429 115 723	
	Manager - Aaron Bertram	0427 477 955	
EMERGENCY	Emergency services	000	
	Speech or hearing-impaired TTY	106	
Non urgent POLICE	Central (non-emergencies)	131 444	
3	Gosnells	9398 0000	
	Forrestfield DFES recorded information line	9359 1033	
FIRE	Regular fire reports - ABC local radio	13 33 37 720 am radio	
HOSPITALS	Armadale Kelmscott Memorial Hospital Perth Children's Hospital	9391 2000 6456 2222	
See Maps for hours and	Fiona Stanley Hospital	6152 2222	
directions	Fioria Startley Flospital	0132 2222	
MEDICAL CENTRES	Maddington Village General Practice	9459 9822	
See Maps for hours and	Maddington, Burslem Drive Medical Centre Granada Medical Practice	9452 0300 9459 4414	
directions	Cannington Medical Centre	6298 9999	
directions	Carrington Medical Centre	0290 9999	
	Daisana Information Contra	40.44.00	
HEALTH INFORMATION &	Poisons Information Centre Health Direct – (For health advice)	13 11 26 1800 022 222	
HELP LINES	Mental Health Emergency Response Line	1300 555 788	
	Kids Help Line	1800 551 800	
	Trido Fielp Enio	1000 001 000	
SES	Emergency assistance	13 25 00	
RANGERS	City of Gosnells	9397 3000	
		40.40.54	
WESTERN POWER	Report and enquire about faults and emergencies	13 13 51	
WATER CORPORATION	Faults, emergencies, and water security	13 13 75	
WATER GORT GRATION			
BUS COMPANIES	Buswest	9395 4444	
	Buswest (24hr)	9395 4422	
	Horizons West	9351 8980	
	A/H Greg	0419 832 028	
	Steve	0413 138 190	
	Adams Coachlines (24hr)	1300 653 803	
	Kalamunda Bus Service	0417 188 434	
	Thomson Coachlines	9493 6199	
MAIN ROADS WA		13 81 38	
EMPLOYEE ASSISTANCE	People Sense	1300 307 912	
	Relationships Australia	1300 364 277	
	Oars Across the Waters	0412 717 697	

Map – Emergency Equipment and Lay Out



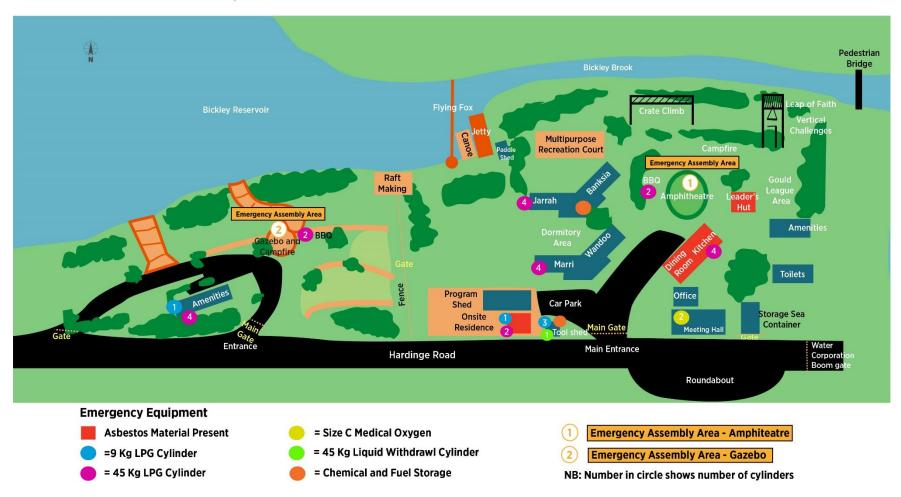
Map - Emergency Equipment and Layout

- Emergency assembly area at the amphitheatre (1)
- Emergency assembly area at the Billabong gazebo (2)
- Emergency evacuation points will be via main entrance gates
- Fire hoses located on the ends of the southern dormitory
- Fire extinguishers are in or at the kitchen, meeting room, office, program shed, cleaning / tool shed, dormitories, onsite residence and the Gould League amenities. Three extinguishers are in the Billabong area in red cabinets.
- Defibrillator and Epi Pens are on the office verandah
- First aid kits are in Program Control room and office
- Trauma kit is in the Program Control room.
- Medical oxygen is in the Program Control room
- Severe bleed kit is in the Program Control room

In an emergency contact 000 immediately and then Camp Management.

HAZMAT Map

Bickley Outdoor Recreation Camp - HAZMAT MAP



In the Event of an Emergency

During Office Hours

In the event of an emergency, the siren will sound for 15 seconds, at 60 second intervals, or a required.
Ensure you know the whereabouts of your group if NOT on programs and gather your group together.
Once you have assembled all members from your group, make your way to the Emergency Assembly Area for your designated site.
Follow the directions from the camp staff member(s).
After Office Hours
Assemble your group members in the Emergency Assembly Area.
Call 000 and follow their instructions.
Call the On-Call Camp Mobile 0429 115 723 , to inform the staff member of the emergency.

In an emergency, contact 000 immediately.
Then contact camp staff on 0429 115 723.

Types of Emergencies

An emergency may arise because of any of the following:

- Fire.
- Bomb Threat.
- Earthquake / Structural Instability.
- Medical Emergency.
- Armed Intrusion / Hold Up.
- Flood / Landslide / Severe Weather.
- Hazardous Materials.
- Other Unforeseen Emergency.

Warden Identification

A Chief Warden / Senior Staff member should be contactable at all times.

All Wardens will be identified by wearing a helmet as follows during an emergency:

White Helmet - Chief Warden

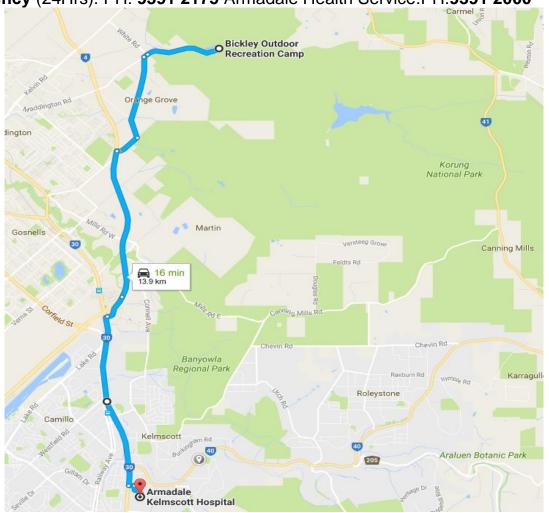
In an emergency a person must be identifiable as being in charge.

Red Helmet - Warden

Green Helmet - First Aid Warden

Map - Armadale Kelmscott Memorial Hospital

3056 Albany Hwy, Mt Nasura, WA 6112 – 13.9 km about 16 mins **Emergency** (24Hrs): PH: **9391 2175** Armadale Health Service: PH:**9391 2000**



Turn RIGHT out of the camp and head down Hardinge Road		1.7 km	3 min
At the Stop sign turn LEFT onto Maddington Road	0.1 km	10sec	
Turn LEFT onto Reservoir Road		2.1 km	3 min
Turn RIGHT onto Gosnells Road East		0.6 km	1 min
Turn LEFT onto Tonkin Hwy		4.5 km	3 min
Turn LEFT onto Albany Hwy Exit		4.9 km	6 min

Turn LEFT into Hospital after Brookton Hwy

Map – Perth Children's Hospital

15 Hospital Avenue, Nedlands WA 6009 – 6456 2222 – 28.1 km about 30 to 35min

Wendlands

Wentlands

Wentlands

Wentlands

Wentlands

Wentlands

Wentlands

Wentlands

Wentlands

Wentlands

West Perth

Perth

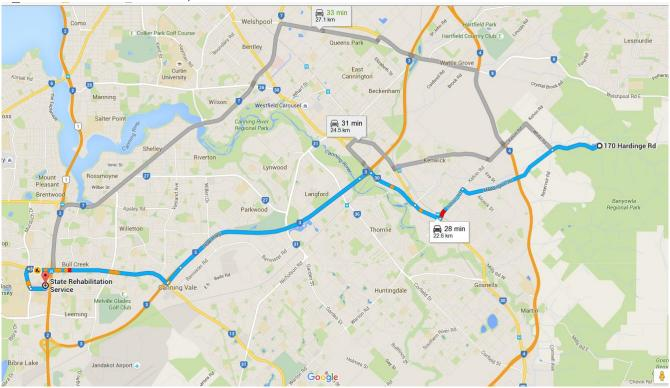
Ball Perth

Bal

Turn RIGHT out of the camp and head down Hardinge Road	1.7 km	2 min
At the Stop sign turn RIGHT onto White Road	1.3 km	2 min
At the roundabout turn LEFT onto Kelvin Road	1.0 km	2 min
Turn RIGHT onto Tonkin Hwy	2.6 km	3 min
Turn LEFT onto Welshpool Road East	2.1 km	4 min
Continue STRAIGHT along Orrong Road	3.8 km	8 min
Continue STRAIGHT along Graham Farmer Fwy	6.1 km	6 min
Turn LEFT onto Loftus Street after the Graham Farmer tunnel	4.1 km	4 min
Turn RIGHT onto Monash Ave	0.1 km	10 sec
Turn RIGHT at roundabout onto Hospital Ave	0.1 km	10 sec

Map – Fiona Stanley Hospital

11 Robin Warren Drive, Murdoch Western Australia 6150 - 6152 2222 - 22.6 km 28 min

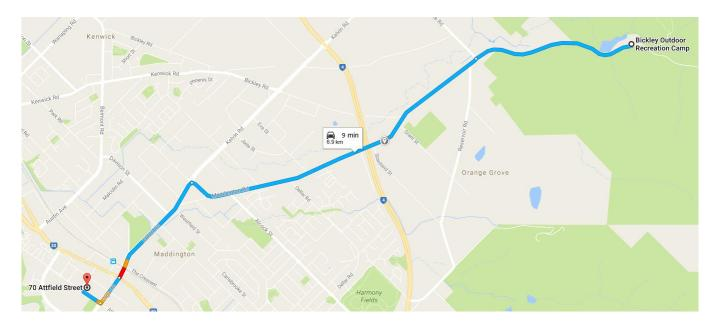


Turn RIGHT out of the camp and head down Hardinge Road	1.7 km	2 min
At the Stop sign continue straight onto Maddington Road	3.4 km	2 min
At the roundabout turn LEFT onto Kelvin Road	1.2 km	2 min
Turn RIGHT onto Albany Hwy	1.0 km	3 min
Veer LEFT onto Kenwick Link	1.8 km	4 min
Turn LEFT onto Roe Hwy entrance ramp	0.4 km	1 min
Continue along Roe Hwy	6.8km	8 min
Veer LEFT onto South Street exit ramp	0.6km	1 min
Turn RIGHT onto South Street	4.6km	4 min
Turn LEFT onto Murdoch Drive	1.2km	1 min
Turn LEFT onto Robin Warren Drive	0.3 km	1 min

Map - Granada Medical Centre

70 Attfield Street, Maddington WA 6109 - **9459 4414** - 6.9 km about 9 min

Bulk Bill?	Monday to Friday	Saturday	Sunday
Mixed	8:00am to 6.00pm	9am to 4:00pm	9:30am to 4pm
Bulk Bill –			
U16's,			
Concession			
Holders			



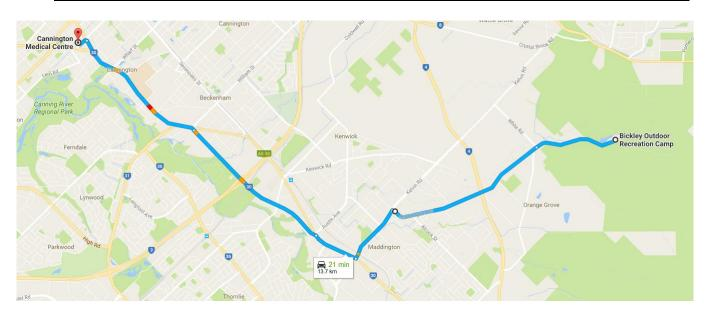
Turn RIGHT out of the camp and head down Hardinge Road	1.7 km	2 min
At the Stop sign go STRAIGHT onto Maddington Road	3.4 km	5 min
At roundabout turn LEFT onto Kelvin Road	1.2 km	2 min
Continue onto Olga Road	0.3 km	15 sec
Turn RIGHT onto Attfield Street	0.2 km	15 sec

Turn RIGHT into Granada Medical Centre

Map - Cannington Medical and Dental Centre

8-10 Hamilton St, Cannington WA - **6298 9999** - 13.7 km about 21 mins

Bulk Bill?	Monday to Friday	Saturday and Sunday
YES – With an appointment	7:00am to 8.00pm	8.00am to 8.00pm
(8.00am to 6.00pm Mon – Fri)	-	_



Turn RIGHT out of the camp and head down Hardinge Road	1.7 km	2 min
At the Stop sign go STRAIGHT onto Maddington Road	3.4 km	5 min
At roundabout turn LEFT onto Kelvin Road	1.2 km	2 min
Turn RIGHT onto Albany Hwy	1 km	2 min
Turn LEFT onto Kenwick Link	3.3 km	4 min
Turn LEFT onto Albany Hwy	2.9 km	4 min
Turn LEFT onto Hamilton St	0.2 km	20 sec

Turn RIGHT into Cannington Medical Centre

Map - Bickley Camp

